Yakima River, Yakima County



# Mid-Columbia Salmon Recovery Region

43

# Mid-Columbia Salmon Recovery Region Indicators

### Human Population: 431,700

**Counties:** Benton, Kittitas, Yakima, and parts of Chelan and Klickitat.

Treaty Tribes: Yakama Nation.

**Listed Fish:** steelhead (threatened) and bull trout (threatened).

Regional Recovery Organization: Yakima Sub-basin Fish and Wildlife Planning Board (http://www.co.yakima.wa.us/ yaksubbasin/).

**Recovery Planning Status:** 

Draft recovery plan for Yakima basin portion of mid-Columbia steelhead and bull trout due in June 2005.

### WRIAs / Water Resource Inventory Areas

30 Klickitat

- 31 Rock-Glade
- 37 Lower Yakima
- 38 Naches
- 39 Upper Yakima
- 40 Alkali-Squilchuck



# Water Quality Status

AND WHAT WE'RE DOING

On our map, dissolved oxygen, pH, temperature, and fecal coliform are used to construct an index. A good rating means the averages for the last five years are of the lowest concern. Waters of moderate concern are rated fair, and waters of highest concern are labeled as poor. Although the index rates overall water quality in a basin, specific locations within the basin may not be meeting one or more of these standards. Cleanup plans completed, underway, or remaining on the 2002 TMDL list are shown by WRIA.

7

24

1

18

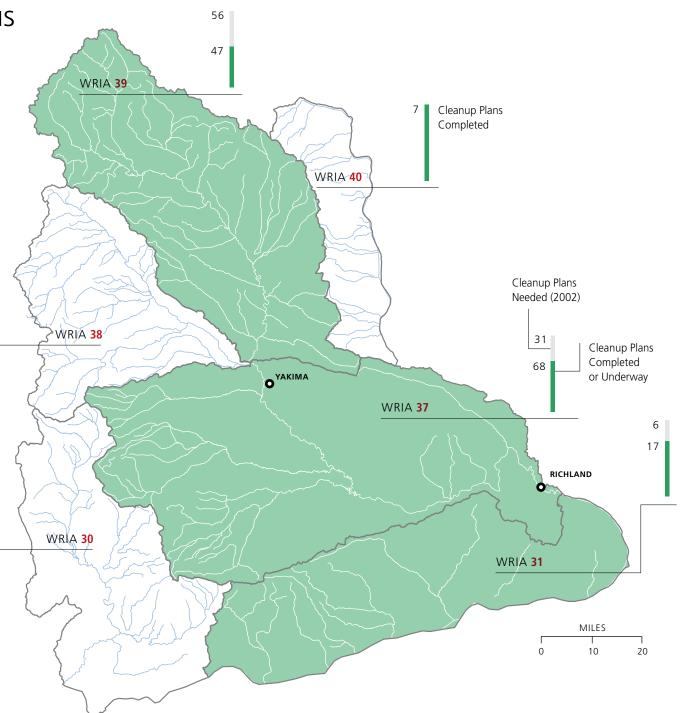
## Water Quality Status Index for Salmon and Watersheds

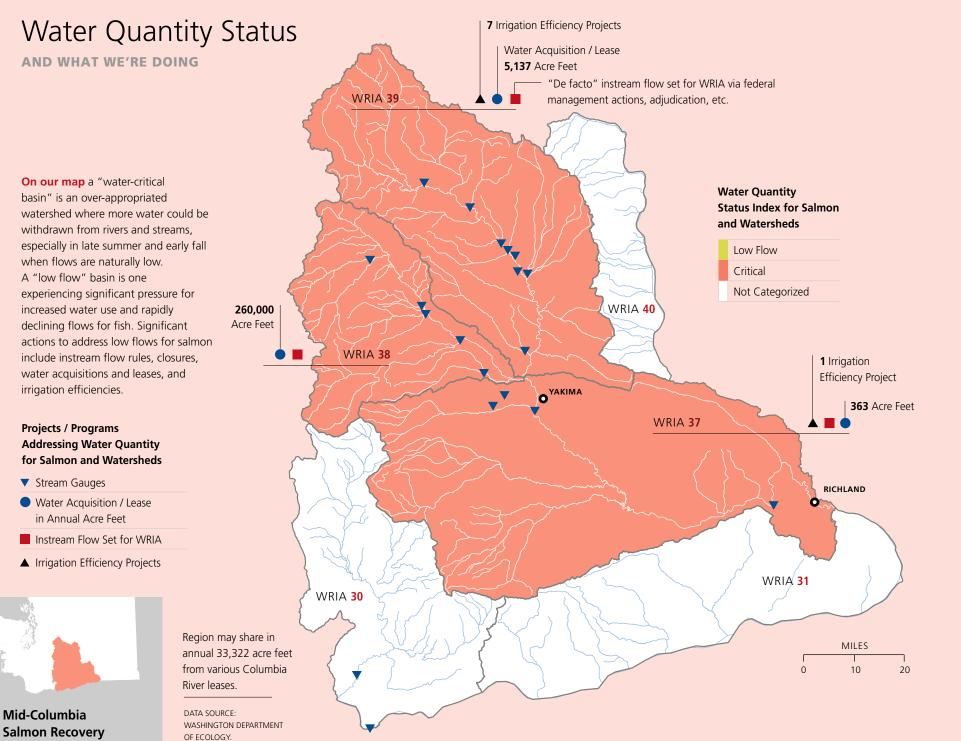
Good Condition Fair Condition Poor Condition Insufficient Data

DATA SOURCE: WASHINGTON DEPARTMENT OF ECOLOGY.



Mid-Columbia Salmon Recovery Region





Region

45

# Habitat Quality Status

AND WHAT WE'RE DOING

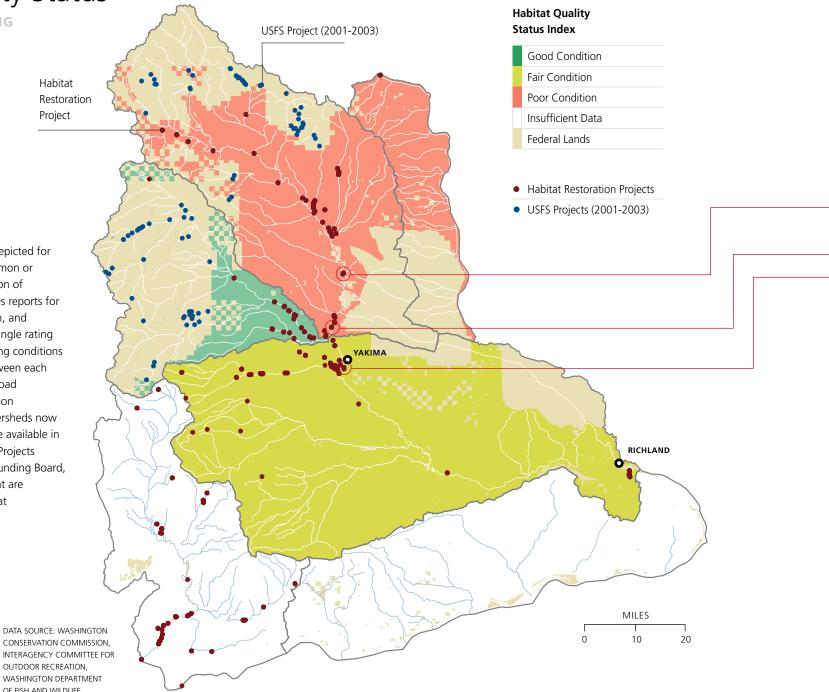
### On our map,

a single salmon habitat rating is depicted for each watershed that produces salmon or steelhead. This rating is a distillation of individual Limiting Factors Analyses reports for floodplain, sedimentation, riparian, and instream conditions. Although a single rating does not allow for the often varying conditions found within each WRIA and between each rated category, it is useful for a broad perspective on conditions for salmon spawning and rearing. Many watersheds now have in-depth analyses that will be available in recovery plans due in June 2005. Projects funded by the Salmon Recovery Funding Board, tribes, or the US Forest Service that are intended to improve stream habitat conditions are shown.



**Mid-Columbia** Salmon Recovery Region

CONSERVATION COMMISSION, INTERAGENCY COMMITTEE FOR OUTDOOR RECREATION, WASHINGTON DEPARTMENT OF FISH AND WILDLIFE, US FOREST SERVICE.



Restoration



### **Lmuma Creek Reparian Restoration** This tributary provides the best opportunity for off-channel rearing of salmon in the Yakima Canyon.

Sprayfield Riparian Enhancement Project

Tree Top Inc. generates wastewater as a byproduct of fruit processing. This water now irrigates vegetation and trees planted to stabilize the stream banks of the Yakima River.

### West Valley Community Park

The Wide Hollow Creek Restoration project, located in Yakima's West Valley Community Park, is a project designed to improve over 3/4 of a mile of degraded habitat. It will also be used to educate students and the public about salmon habitat needs.

### Mid-Columbia River Wild Steelhead Spawners

- Composite spawner abundance and target goal for 2 of 6 populations.
- Target Goal from NOAA-Fisheries.

15,000 spawners





Volunteers Contributed to Many Projects Youngsters from the

Northwest Service Academy volunteered in the Lmuma Creek project to build fences and place rootwads.

# Barriers to Fish Passage

AND WHAT WE'RE DOING

### On our map

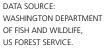
we have chosen to depict barriers independent from the habitat quality map because impaired access to streams is one of the more significant factors limiting salmon. We depict only blockages affecting anadromous fish, and do not show bull trout blockages. The effort to document locations of fish passage barriers repaired since 1999 was just initiated this year (2004), so some projects may not be displayed on this map. This map shows completed projects funded by the Salmon Recovery Funding Board, Washington Department of Transportation, Washington Department of Natural Resources, local governments, or US Forest Service that remove barriers for anadromous fish. We expect ongoing mapping efforts will continue to reveal projects.

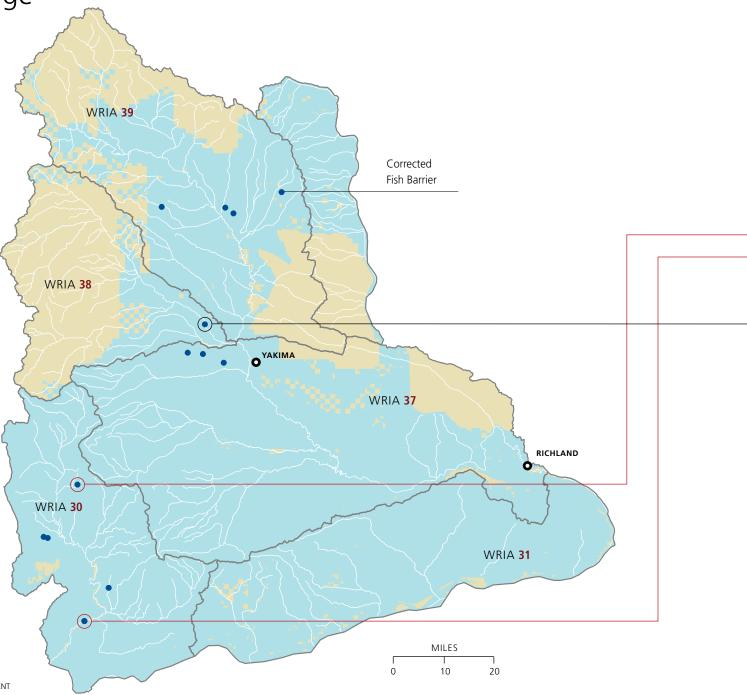


Federal Lands



Mid-Columbia Salmon Recovery Region







### **Surveyors Creek Fish Enhancement**

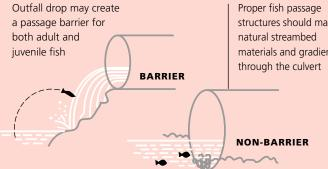
This project was designed to give spring Chinook and steelhead access to the excellent juvenile rearing conditions found along upper reaches of Surveyors Creek.

An improperly placed, undersized culvert blocking fish passage was replaced with this one that now allows the creek to function naturally.

### Logging Camp Creek Fish Passage

Logging Camp Creek is a tributary of the Klickitat River. This project re-established historic steelhead access to spawning areas by creating a channel for the fish.





# structures should mantain materials and gradient

### **River Fish Screen** The city of Yakima reduced impacts on salmon from maintenance with the installation of fish screens.

2004 STATE OF SALMON IN WATERSHEDS 49